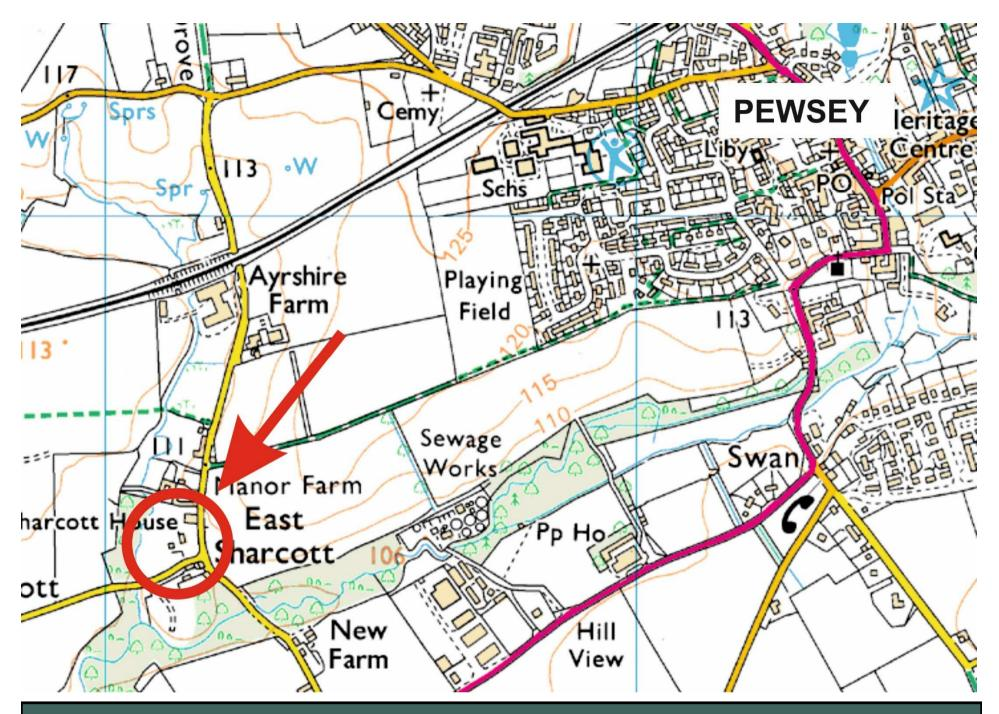
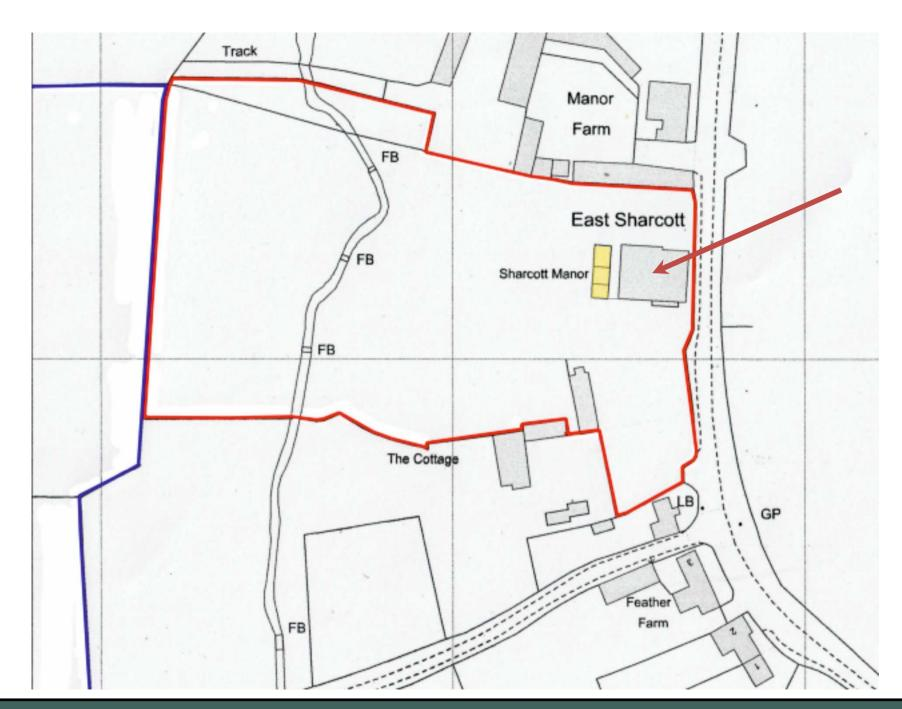


# Eastern Area Planning Committee

15<sup>th</sup> July 2021







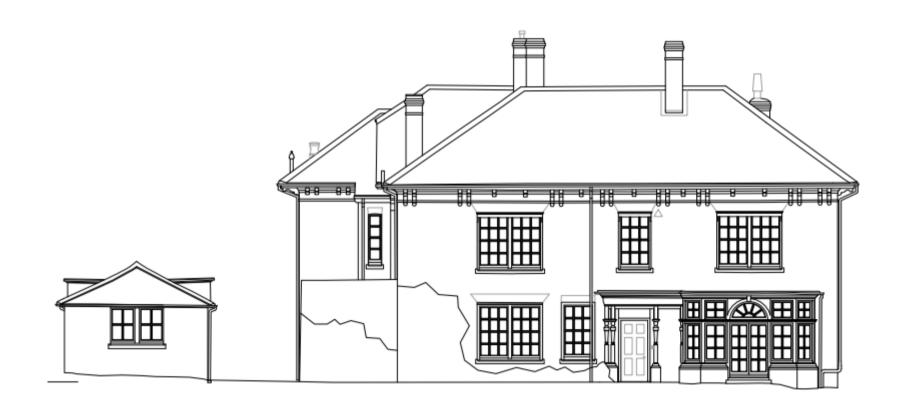
VIEW APPROACHING THE SITE ALONG THE ROAD FROM THE SOUTH



**PHOTO - FRONT ELEVATION** 



PHOTO - FRONT ELEVATION OF OUTBUILDING

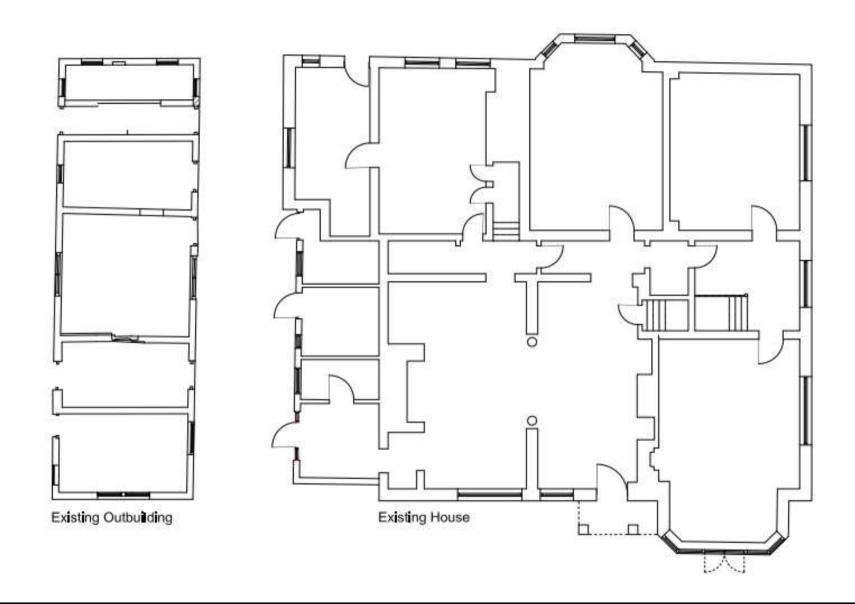





Existing North Elevation









**CONNECTING COURTYARD – FACING SOUTH** 



### North elevation

- Poor brickwork condition
- Modern cementitious render
- Partial failure of roof



### North-West corner

- Very damp brickwork below floor level
- Missing mortar joints (typical)
- Poor brickwork condition generally at low level (typical)
- · Shallow 'foundations'

### STRUCTURAL REPORT




### West elevation

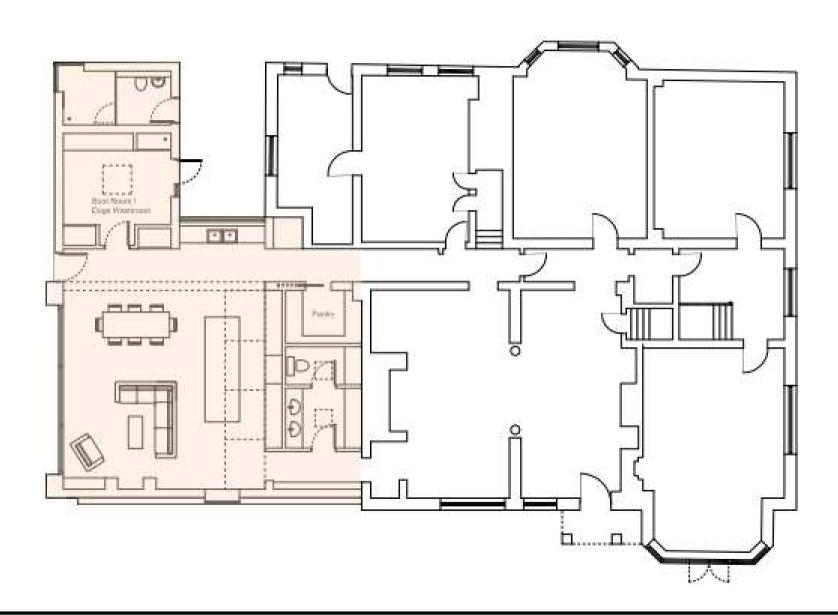
- Very damp & damaged brickwork below floor level
   Missing mortar joints (typical)
   Poor brickwork condition generally at low level (typical)
  Deflected ridge line
  Vine growth in masonry



### South-West corner

- Eroded/missing mortar joints behind tank
- Cementitious pointing 'repairs'
- Vertical crack between South and West elevations











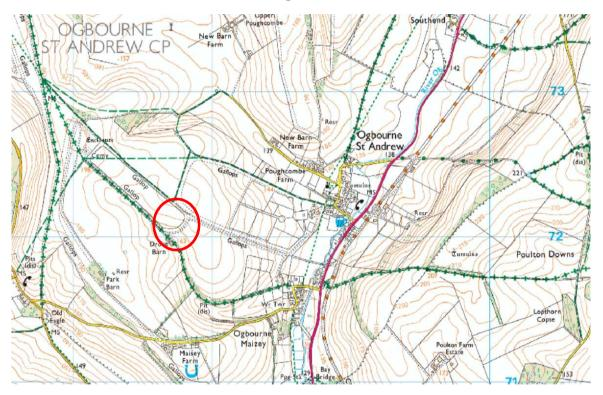


# WILDLIFE AND COUNTRYSIDE ACT 1981

THE WILTSHIRE COUNCIL PARISH OF OGBOURNE ST ANDREW PATH NO.38 DEFINITIVE MAP AND STATEMENT MODIFICATION ORDER 2020

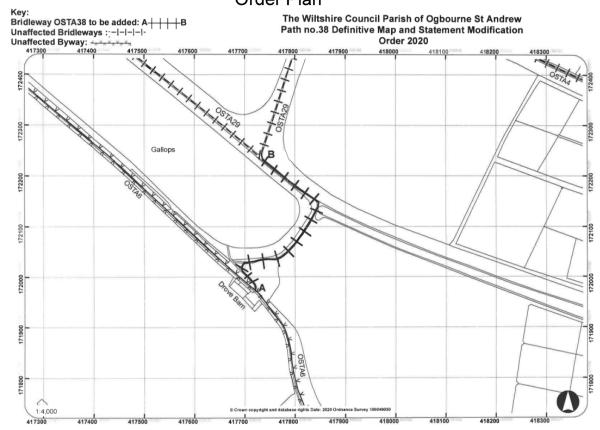


### **Location Plan – Ogbourne St Andrew**






### Order Plan



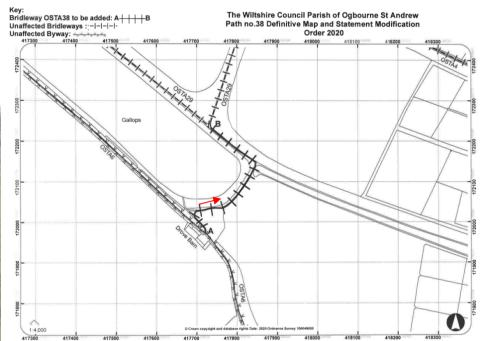




Order route leaves byway OSTA6 at point A on the order map.



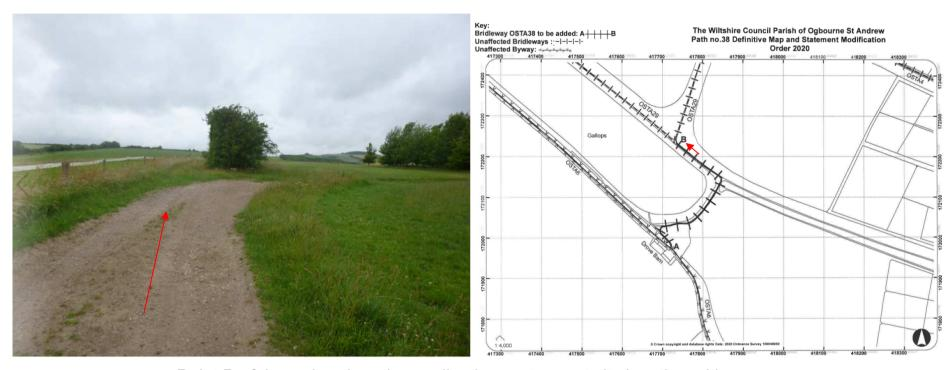












Point B of the order plan- the application route meets its junction with bridleway OSTA29 continuing north west and north



### Representations and Objections

- 31 User evidence forms submitted claiming use of the application route
- 13 Of those users claim use on horseback or bicycle ( use in the manner of a public bridleway)
- 28 Users in total claim use on foot.
- 1 Objection received to the order



## **Key Points**

- Route used **as of right** from 2000-2020
- As of right = without permission, secrecy or force.
- No definitive evidence of landowner's lack of intention to dedicate the route
- Order capable of confirmation on balance of probabilities.

